

City of Costa Mesa Introduction to Redistricting

# Redistricting – Why Now?

- □ Costa Mesa moved to districts in 2017 after voters approved Measure EE in November 2016
- □ Costa Mesa election used districts for first time in 2018 for Districts 3, 4, 5 and in 2020 for Districts 1, 2, 6
- □ Redistricting is required when the decennial Census data is released, once every ten years
- □ Due to the pandemic, delays in receiving the Census data have delayed states, counties, cities, and other jurisdictions throughout California and the US
- □ New laws like the Fair Maps Act have changed how districts are drawn and how the process is conducted



# Redistricting Process

Step	Description
Informational Session August 3, 2021	Explain the redistricting process  Educate and solicit input on communities of interest
Census Data Release August 16, 2021	Census Bureau releases official 2020 Census population data; official state prisoner-adjusted counts to be released on Sept 20, 2021
Public Hearing 1 October 19	Educate and solicit input on communities of interest
Community Forums October 23, December 1 & January 8	Workshops held at different locations throughout the community to provide training on the tools and take public comment on communities of interest/draft maps
Two Draft Map Hearings November 16 & February 15	Two Public Hearings to discuss and revise the draft maps and to discuss the election sequence.
<b>Map Adoption</b> March 2022	Final map must be posted at least 7 days prior to adoption. State deadline for adoption is April 17, 2022
November 2022	First Election with new districts



### Redistricting Rules and Goals

#### 1. Federal Laws

Equal Population
Federal Voting Rights Act
No Racial Gerrymandering



### 2. California Criteria for Cities

- 1. Geographically contiguous
- 2. Undivided neighborhoods and "communities of interest"

(Socio-economic geographic areas that should be kept together)

- 3. Easily identifiable boundaries
- 4. Compact

(Do not bypass one group of people to get to a more distant group of people)

Prohibited: "Shall not favor or discriminate against a political party."

# 3. Other Traditional Redistricting Principles

Minimize voters shifted to different election years

Respect voters' choices / continuity in office

Future population growth

Preserving the core of existing districts



### Defining Neighborhoods

1<sup>st</sup> Question: What is your neighborhood?

2<sup>nd</sup> Question: What are its geographic boundaries?

#### Examples of physical features defining a neighborhood boundary:

- Natural neighborhood dividing lines, such as highway or major roads, rivers, canals and/or hills
- Areas around parks or schools
- Other neighborhood landmarks

In the absence of public testimony, planning records and other similar documents may provide definition.





# Beyond Neighborhoods: Defining Communities of Interest

#### 1<sup>st</sup> Question: What defines your community?

- Geographic Area, plus
- Shared issue or characteristic
  - Shared social or economic interest
  - Impacted by county policies
- Tell us "your community's story"

2<sup>nd</sup> Question: Would this community benefit from being "included within a single district for purposes of its effective and fair representation"?

Or would it benefit more from having multiple representatives?

Definitions of Communities of Interest may <u>not</u> include relationships with political parties, incumbents, or political candidates.



#### Demographic Summary of Existing Districts

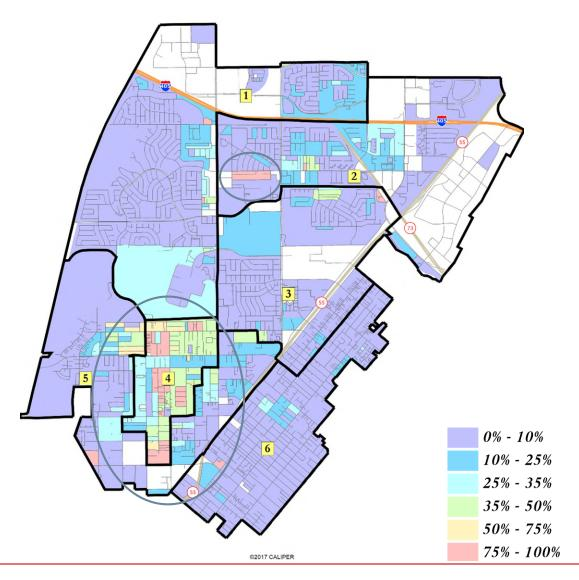
District		1	2	3	4	5	6	Total
2020	2020 Est. Total Pop	19,636	19,506	17,709	17,483	19,006	18,797	112,137
<b>/</b>	Deviation from ideal	947	817	-981	-1,207	317	108	2,153
	% Deviation	5.06%	4.37%	-5.25%	-6.46%	1.69%	0.58%	11.52%
2020 Total Pop	% Hisp	24%	31%	32%	77%	42%	16%	36%
	% NH White	56%	45%	53%	16%	46%	72%	48%
	% NH Black	2%	2%	1%	1%	2%	1%	2%
	% Asian-American	14%	18%	10%	5%	7%	6%	10%
	Total	14,607	14,484	12,107	7,653	11,817	14,283	74,953
Citizen Voting Age Pop	% Hisp	17%	21%	18%	57%	28%	12%	23%
	% NH White	67%	52%	69%	33%	62%	80%	63%
	% NH Black	3%	5%	2%	1%	2%	1%	2%
	% Asian/Pac.Isl.	12%	21%	10%	7%	8%	6%	11%

Estimates using official 2020 State-Adjusted Census Data

Each of the 6 districts must contain about 18,690 people.

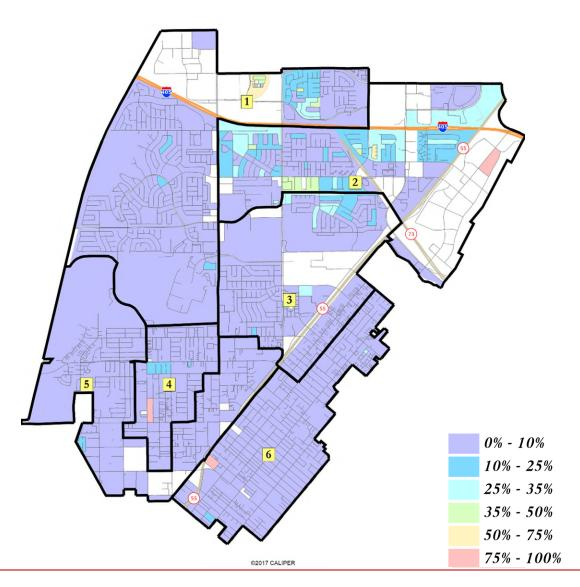


### Latino Citizen Voting Age Population



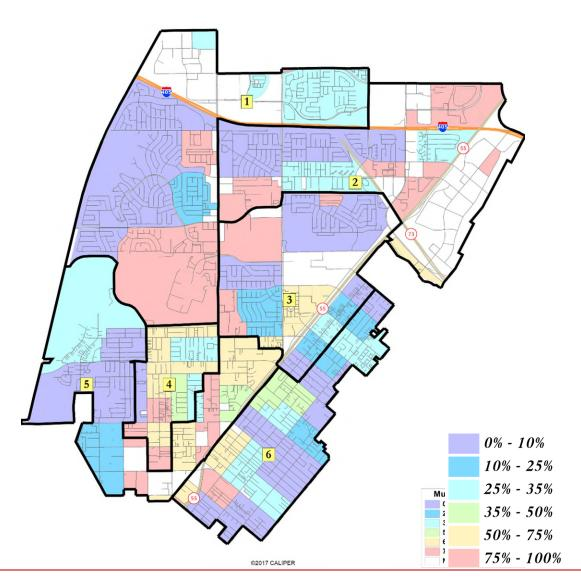


#### Asian-American Citizen Voting Age Population





### Multi-Family Housing





### Public Mapping and Map Review Tools

- Different tools for different purposes
- Different tools for different levels of technical skill and interest
  - Simple "review draft maps" tool
  - Easy-to-use "Draw your neighborhood" tool
  - Paper- and Excel-based simple "Draw a draft map" tools
  - Powerful, data-rich "Draw a draft map" tool

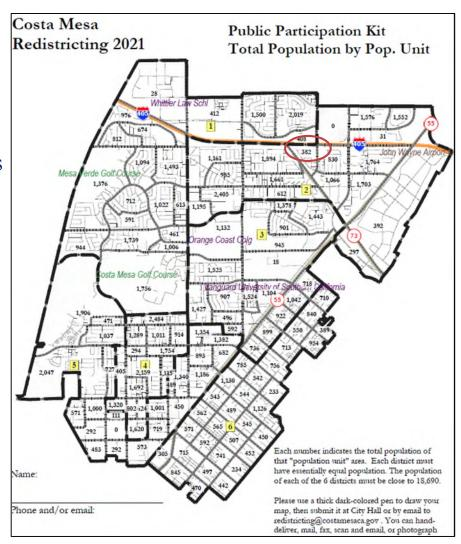
Whether you use the powerful (but complicated) online mapping tool, Excel, the paper kit, or just draw on a napkin, we welcome your maps!



## Simple Map Drawing Tool

#### Paper "Public Participation Kit"

- For those without internet access or who prefer paper
- Total Population Counts only no demographic numbers





#### Simple Map Drawing Tool + Excel Supplement

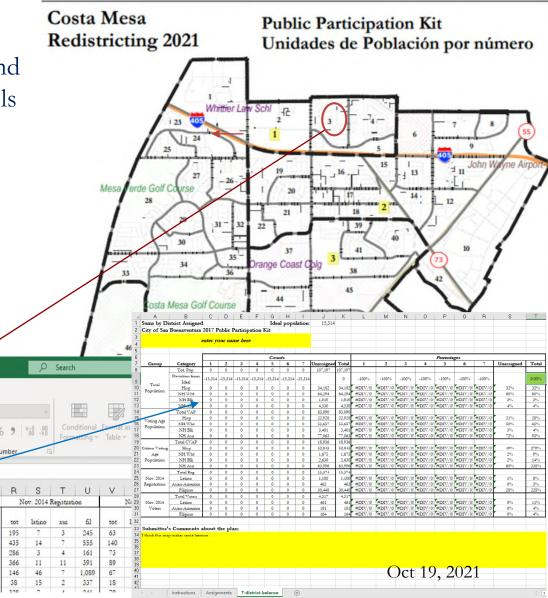
#### "Public Participation Kit"

 For those who know Excel and do not wish to use online tools

Lake Forest 5-district Kit\_ENG.xlsx +

- Adds Citizen Voting Age Population (CVAP) data
- Excel does the math

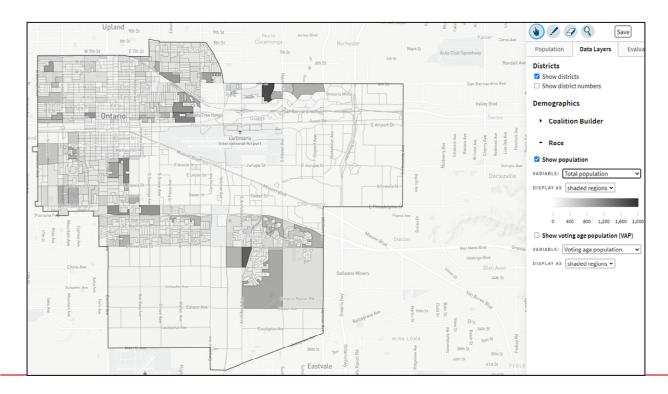
AutoSave Off 🖫



#### **DistrictR**

#### "Draw Your Community of Interest" focus

- Also includes simple district-mapping tool
- Only available in English
- Similar external options: Representable.org, DrawMyCACommunity.org

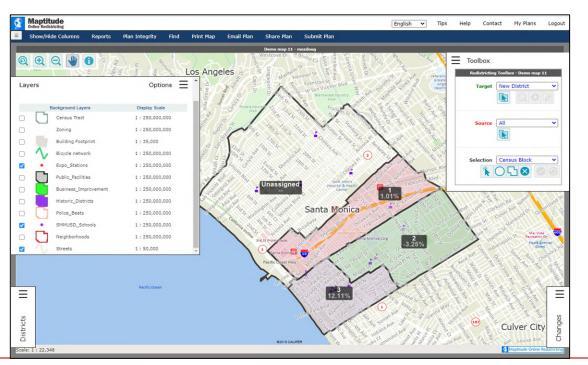




### Caliper's "Maptitude Online Redistricting"

#### Full Database, Powerful Online Mapping Tool

- Powerful, common, data-rich online tool
- Six language options: English, Spanish, Portuguese, Vietnamese, Mandarin and Korean
- Quick Start Guide



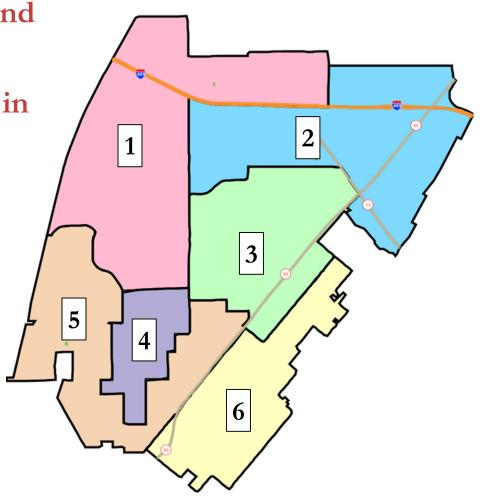


### Public Hearing & Discussion

What is your neighborhood and what are its boundaries?

What other notable areas are in the City, and what are their boundaries?

Any questions about the mapping tools?





### Share Your Thoughts

#### Phone

714-754-5225 (City Clerk's Office)

#### **Email**

Redistricting@costamesaca.gov

Website

http://redistrictcostamesa.org/

