

City of Duarte

2nd Redistricting Public Hearing

2021 Duarte Redistricting

- ☐ The 2021 redistricting process
 - Project timelines
 - Key deadlines
 - Next steps and hearings



Duarte Elections

☐ Council Members hold 4 -year terms

• Districts 1, 4, 5 & 6 terms end November 2022

• Districts 2, 3 & 7 terms end November 2024



Redistricting Process

Step	Description
Two Initial Hearings September 28 & January 11	Held prior to release of draft maps. Education and to solicit input on the communities in the Districts.
US Census Data Release Mid-August 2021	Census Bureau released official 2020 Census population data.
California Data Release Late September 2021	California Statewide Database released California's official 'prisoneradjusted' 2020 redistricting data.
Two Draft Map Hearings February 8 and March 8	Two Public Hearings to discuss and revise the draft maps and to discuss the election sequence.
Map Adoption By April 17, 2022	Final map must be posted at least 7 days prior to adoption. Map adopted via ordinance



Redistricting Rules and Goals

1. Federal Laws

Equal Population
Federal Voting Rights Act
No Racial Gerrymandering



2. California Criteria for Cities

- 1.Geographically contiguous
- 2.Undivided neighborhoods and "communities of interest"

(Socio-economic geographic areas that should be kept together)

- 3. Easily identifiable boundaries
- 4.Compact

(Do not bypass one group of people to get to a more distant group of people)

Prohibited:

"Shall not favor or discriminate against a political party."

3. Other Traditional Redistricting Principles

Minimize voters shifted to different election years

Respect voters' choices / continuity in office

Future population growth

Preserving the core of existing districts



Existing Districts Demographics

City of Duarte - Existing Districts Total Population Demographics											
District	Total Pop	Deviation	% Deviation	Hispanic	% Hispanic	NH White	% NH White	NH Black	% NH Black	NH Asian	% NH Asian
1	3,450	336	10.79%	1,109	32.14%	1,133	32.84%	218	6.32%	896	25.97%
2	2,740	-374	-12.01%	1,156	42.19%	590	21.53%	158	5.77%	746	27.23%
3	3,329	215	6.90%	1,409	42.33%	931	27.97%	187	5.62%	734	22.05%
4	2,860	-254	-8.16%	1,263	44.16%	759	26.54%	239	8.36%	534	18.67%
5	3,458	344	11.05%	1,209	34.96%	943	27.27%	252	7.29%	987	28.54%
6	3,058	-56	-1.80%	2,102	68.74%	312	10.20%	78	2.55%	518	16.94%
7	2,903	-211	-6.78%	2,225	76.64%	228	7.85%	97	3.34%	307	10.58%
Totals	21,798		23.06%	10,473		4,896		1,229		4,722	

City of Duarte - Existing Demographics Citizen Voting Age Population (CVAP) Demographics									
		Hisp	% Hisp	NH White	% NH White	NH Black	% NH Black	NH Asian	% NH Asian
District	Total CVAP	CVAP	CVAP	CVAP	CVAP	CVAP	CVAP	CVAP	CVAP
1	3,141	931	29.63%	1,412	44.94%	208	6.63%	520	16.57%
2	2,198	824	37.48%	723	32.90%	153	6.94%	400	18.20%
3	3,055	1,355	44.37%	1,048	34.30%	197	6.43%	417	13.64%
4	2,725	1,022	37.51%	1,119	41.07%	186	6.81%	340	12.48%
5	2,700	822	30.45%	1,036	38.39%	198	7.34%	598	22.15%
6	2,786	2,017	72.40%	382	13.70%	122	4.39%	292	10.48%
7	2,413	1,470	60.92%	380	15.77%	203	8.40%	199	8.26%
Totals	19,018	8,442		6,101		1,266		2,767	



Existing Districts

Royal Oaks Dr

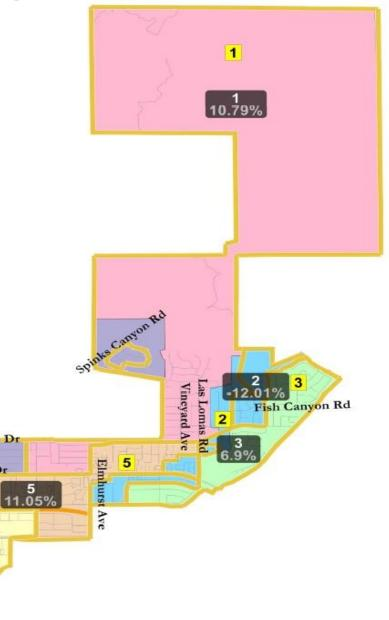
E Huntington Dr

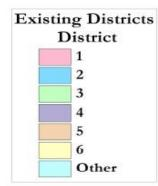
6 -1.8%

©2021 CALIPER

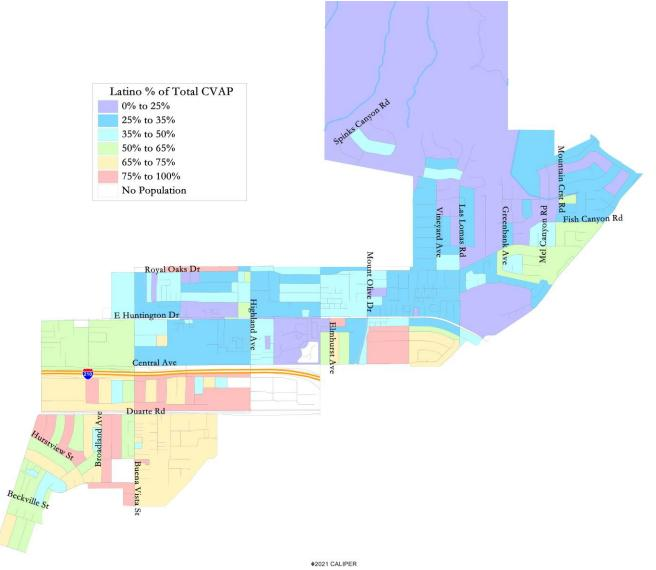
Loadland Ave

City of Duarte Existing Districts



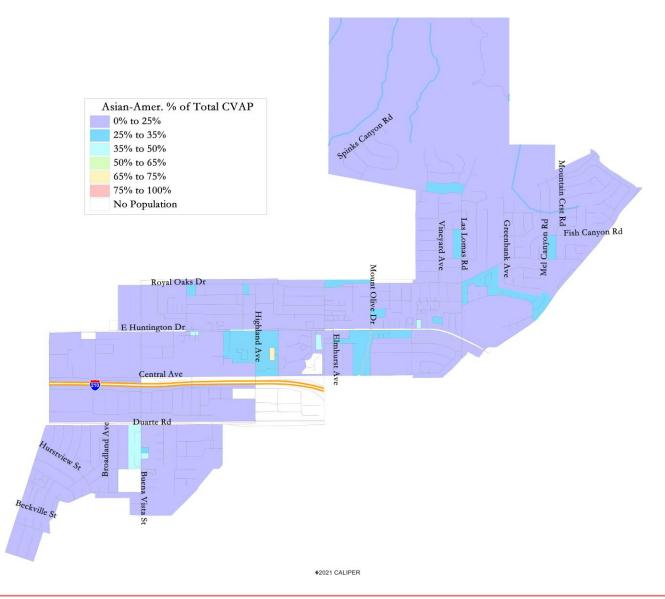


Latino CVAP



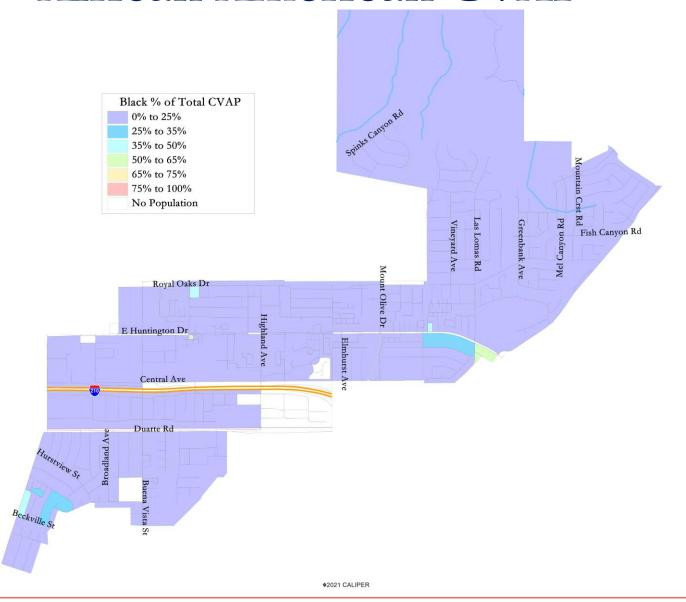


Asian American CVAP

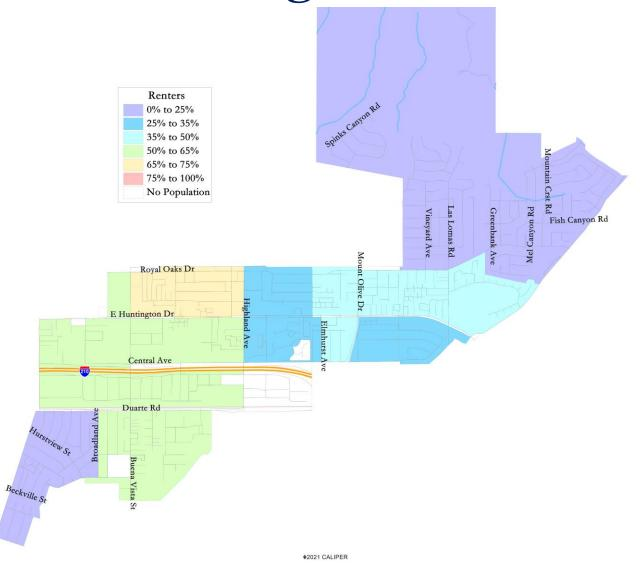




African American CVAP



Percentage Renters





Defining Neighborhoods

1st Question: What is your neighborhood?

2nd Question: What are its geographic boundaries?

Examples of physical features defining a neighborhood boundary:

- Natural neighborhood dividing lines, such as highway or major roads, rivers, canals and/or hills
- Areas around parks or schools
- Other neighborhood landmarks

In the absence of public testimony, planning records and other similar documents may provide definition.



Beyond Neighborhoods: Defining Communities of Interest

1st Question: What defines your community?

- Geographic Area, plus
- Shared issue or characteristic
 - Shared social or economic interest
 - Impacted by county policies
- Tell us "your community's story"

2nd Question: Would this community benefit from being "included within a single district for purposes of its effective and fair representation"?

Or would it benefit more from having multiple representatives?

Definitions of Communities of Interest may <u>not</u> include relationships with political parties, incumbents, or political candidates.



Beyond Neighborhoods: Defining Communities of Interest

1st Question: what defines your community?

- □ Geographic Area, plus
- □ Shared issue or characteristic
 - Shared social or economic interest
 - Impacted by city/county policies
- □ Tell us "your community's story"

2nd Question:

Would this community benefit from being "included within a single district for purposes of its effective and fair representation"?

Or would it benefit more from having multiple representatives?



Definitions of Communities of Interest may <u>not</u> include relationships with political parties, incumbents, or political candidates.

Possible Neighborhoods / Communities

- ☐ Areas around City Hall
- ☐ Areas around Duarte/City of Hope Gold Line Station
- ☐ Areas north of 210 Freeway
- Other areas of interest



2nd Hearing

Next Steps:

- □ Council Discussion, then Action:
 - Provide feedback on areas that meet each AB 849 definition:
 - ""neighborhoods"
 - "communities of interest . . . that should be included within a single district for purposes of its effective and fair representation."



Key Dates and Next Steps

Early 2022	Mapping software released to the public.
September 28, 2021	1st Public Hearing held prior to the release of draft maps
October 2021	Redistricting data available. US Census data released in mid-August. California released prisoner-adjusted redistricting in late September.
January 11, 2022	2 nd Public Hearing to identify "neighborhoods" and "communities of interest."
TBA	Maps due from the public.
February 15, 2022	Proposed 3 rd Public Hearing
March 8, 2022	Ordinance introduction hearing. Must be completed no later than April 17, 2022.
April 17, 2022 (E-205)	City deadline to adopt and submit map to Registrar
November 2022	2022 Election

