

#### City of La Palma Draft Plan Presentation

Justin Levitt, Vice-President

National Demographics Corporation (NDC)

September 6, 2022

# **Districting Timeline**

Step	Description
Public Hearing 1	Overview of Process, Outreach Preview, Communities of Interest;
May 3, 2022	Community Feedback.
Public Hearing 2	Map Drawing Criteria, Communities of Interest; Mapping Tools;
May 17, 2022	Community Feedback.
<b>Community Workshop</b>	Map Drawing Criteria, Communities of Interest; Mapping Tools;
June 21, 2022	Community Feedback.
Maps Published June 28, 2022	Maps must be posted 7 days prior to the public hearing at which they are discussed
<b>Public Hearing 3</b>	Hearing to look at the first round of draft maps, discuss and revise
July 5, 2022	the draft maps, and to discuss the election sequence.
<b>Deadline for August 2nd</b> July 21, 2022	Deadline for new/revised map submissions for the August 2 <sup>nd</sup> Public Hearing
<b>Revised Maps Published</b> July 26, 2022	Maps must be posted 7 days prior to the public hearing at which they are discussed
Public Hearing 4 August 2, 2022	Hearing to look at the second round of draft maps, discuss and revise the draft maps, and to discuss the election sequence.
Public Hearing 5/	Introduce ordinance & first reading to establish by-district
Selection of Map	elections.
September 6, 2022	September 6, 202

### **Redistricting Rules and Goals**

#### 1. Federal Laws

Equal Population Federal Voting Rights Act No Racial Gerrymandering



#### 2. California Criteria for Cities

- 1. Geographically contiguous
- 2. Undivided neighborhoods and "communities of interest"

(Socio-economic geographic areas that should be kept together)

- 3. Easily identifiable boundaries
- Compact

   (Do not bypass one group of people to get to a more distant group of people)

#### **Prohibited:**

"Shall not favor or discriminate against a political party." 3. Other Traditional Redistricting Principles

Respect voters' choices / continuity in office

Future population growth

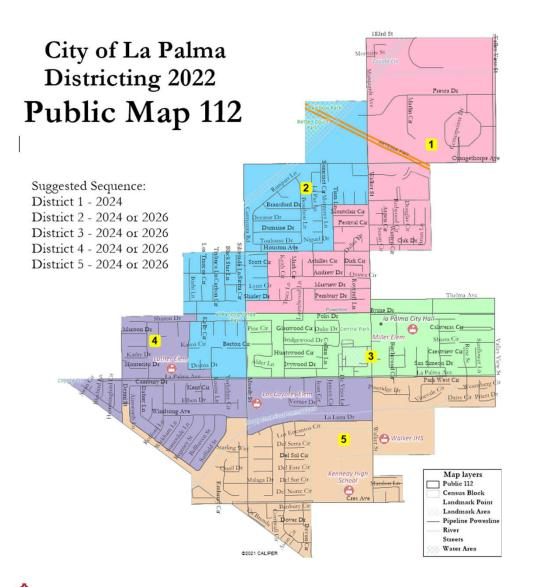
#### Draft Maps

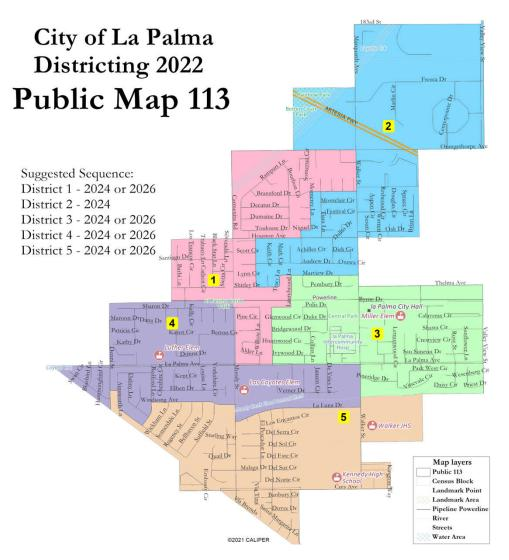
# All maps are also available on the <u>Interactive Web Viewer</u>



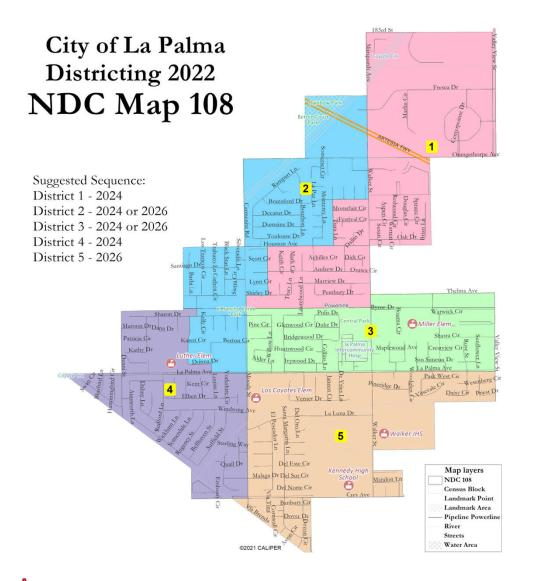
September 6, 2022

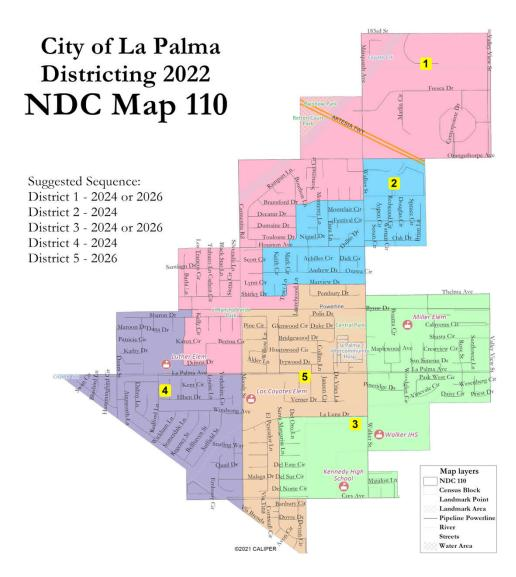
#### New Maps



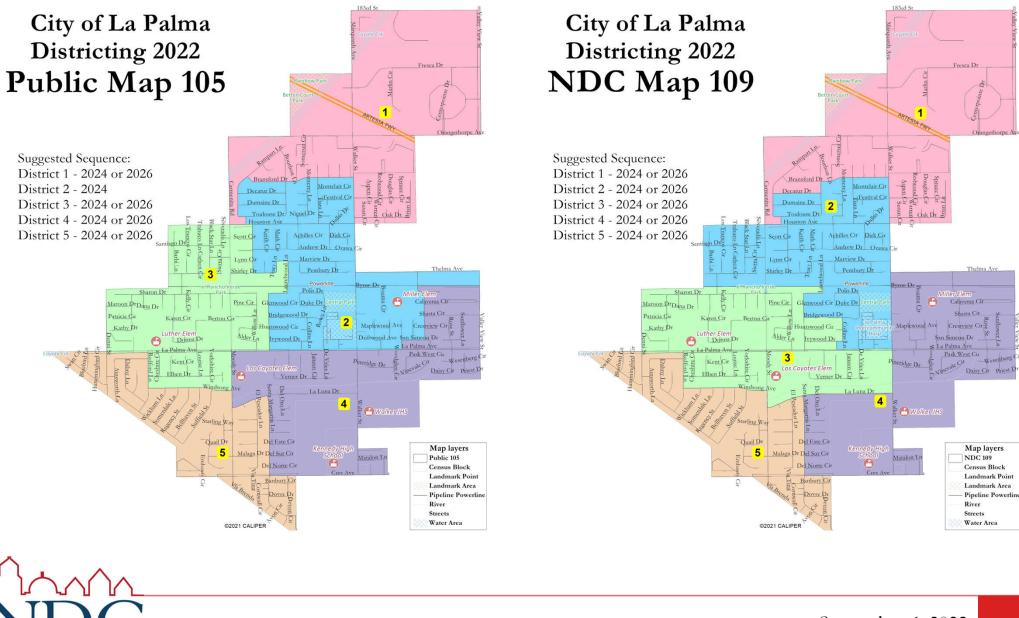


## Area north of Houston split evenly

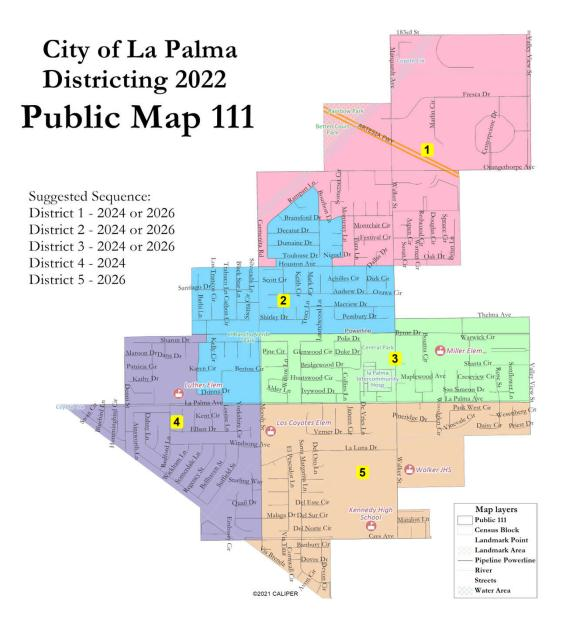




### Central D2/South D5



#### Sutherland Draft



### Public Hearing & Discussion

- What do you like or dislike about each draft map?
- Which map would serve the city best over the next decade?

#### **Recommendation:**

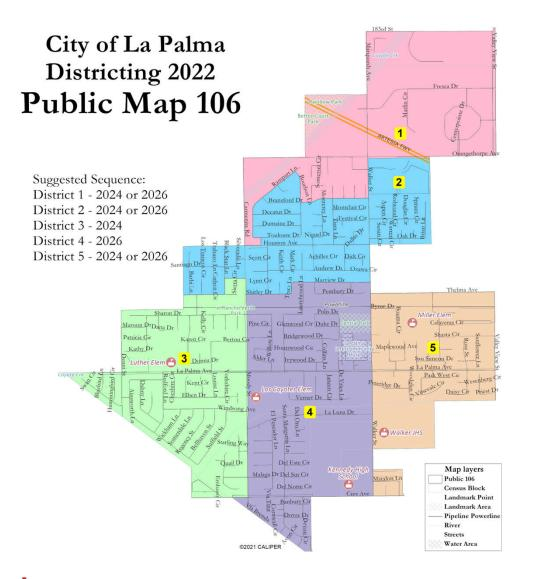
- 1. Approve an ordinance adopting district elections
- 2. Adopt a resolution selecting a map and a sequence of elections.

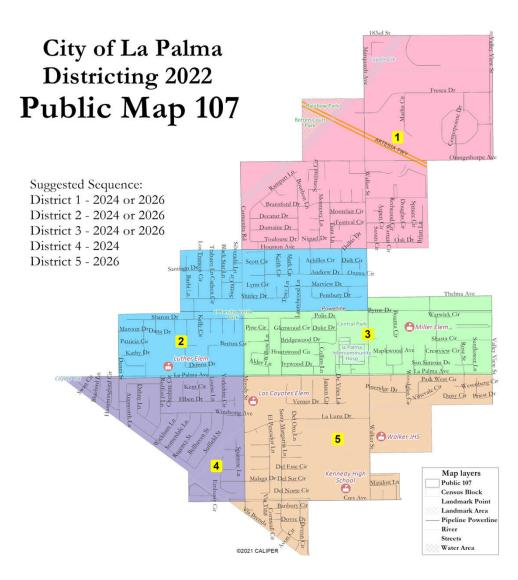
#### Share Your Thoughts

#### Website www.CityofLaPalma.org/Districting Phone (714) 690-3358 Email Districting@CityofLaPalma.org



#### Not balanced & concept maps





#### Sutherland Drafts

